

GLI Solutions Ltd.

mapcat.com, gli-solutions.com

GLI Solutions 10.10.2017.



About GLI Solutions Inc

- **GLI Solutions** is founded in 2013 by founders and former management members of navigation software company NNG (
- Team is a group of professionals with decades of GIS technology, Location based solutions, and ITS experience.
- Expertise in
 - Data to Location
 - Location to Service
 - Service to Solution

- MAPCAT technology provides location intelligence services by using open/closed, custom, sensor, big data
- Already used in
 - Mission critical applications in the **public sector** (road toll systems, operation management systems, parking fee collection system, data warehousing)
 - **Private sector** (Fleet management services, data as a service).
 - **End user services** by public map portals (mapcat.com, terkepem.hu)

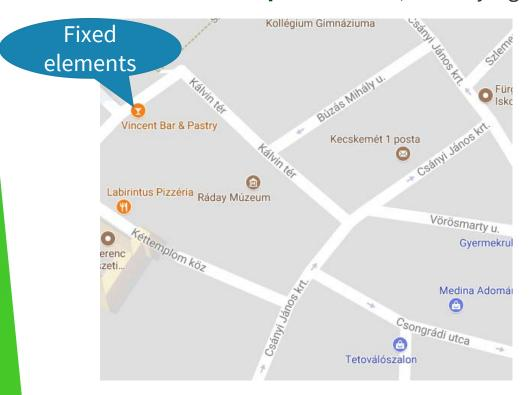


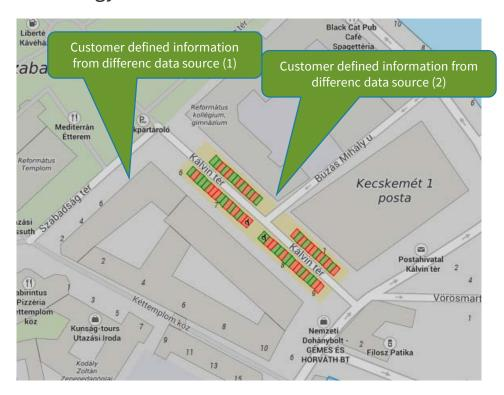
What makes us different

- It serves commercial applications with B2B services, operating as a backend GIS technology for web, and mobile applications
- No need to replace existing GIS system. MAPCAT can operates as a single solution or as an overlay of formerly installed GIS
- Location based services using data platform enables the implementation of smart city concept. MAPCAT is not just for taking inventory, it is for localize event, analyze and act
- Organization independent within a company. All departments are able to offer data as input, and make services of use
- Customized, user-defined map views
- Common data and services platform at MAPCAT cloud to exchange shared data and services

Differences between Google Maps and MAPCAT

- Multi-source GIS data integration. Able to use open / closed, customer, sensor data in the same solution
- Data and maintenance remains at data owner, MAPCAT only utilize it, either On-premises, cloud and mobile deployment
- Real-time data visualization and utilization of data, triggering events, decisions
- Solves user specific issues, not only a generic GIS technology







MAPCAT for Business

Governments

- Greenfield investment or over existing GIS solution
- For inventory and planning
- Issue specific features

Enterprise solutions

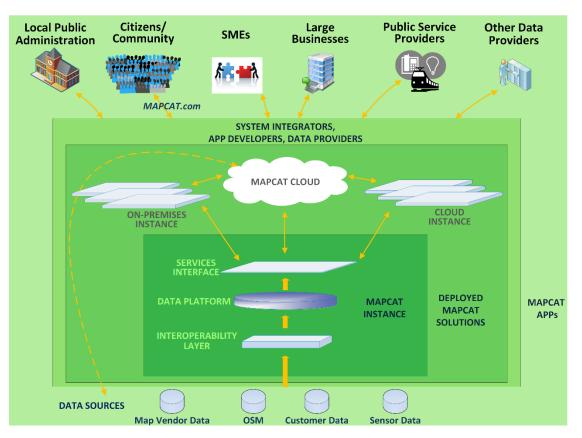
- Multi-source
- Translates the organization behavior to GIS tools
- Extendable with solutions to customer specific issues
- Exchange data and services between deployed MAPCATs
- On-premises or cloud based

Emergency sector

- Incident map and report
- Live action map
- Cost calculation for operation
- Map based action control

Public service sector

Data conversion or data as a service to manage infrastructure e.g. electricity or waterworks company (vou can examine how traffic reacts to any changes)



Logistics

- MapMatch, determining the position of the vehicle to map
- Collect-Distribute module optimalizes on-demand fleet control by incoming customer data or builtin busines logic
- Proper routes to right admission, optimized cost of transportation

Navigation

• Integration with a central planner, enterprise systems, client data, or other dynamic data sources

